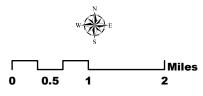
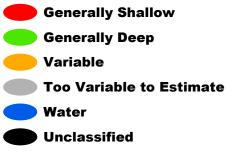
# **Depth to Bedrock**

Township of Washington Morris County, New Jersey



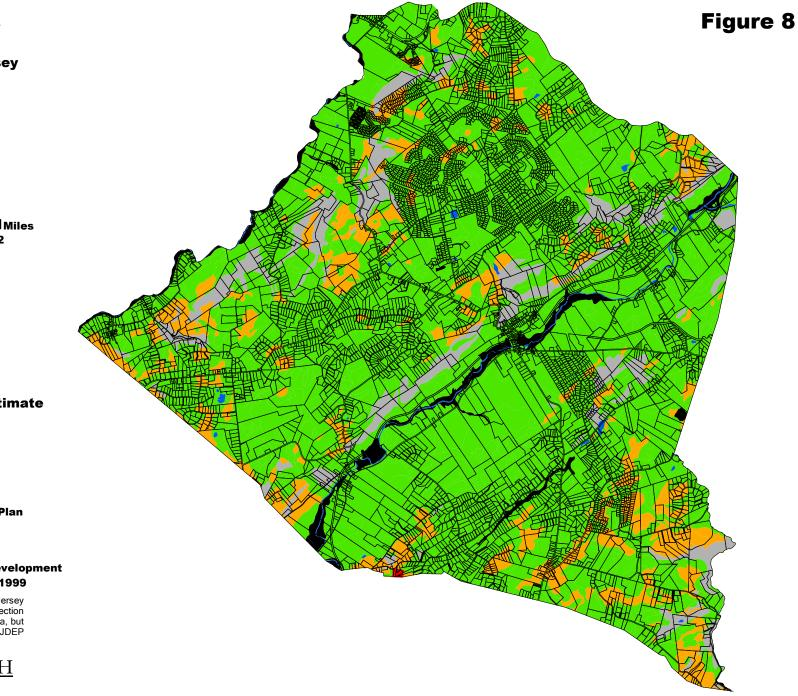
### Legend



Washington Township Master Plan Adopted December 2003

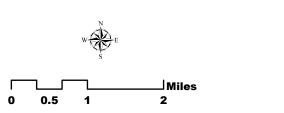
Data Sources: Morris County Planning and Development NJDEP and USDA NRCS - May 1999





# **Highly Erodible Lands- Water**

Township of Washington Morris County, New Jersey



### Legend

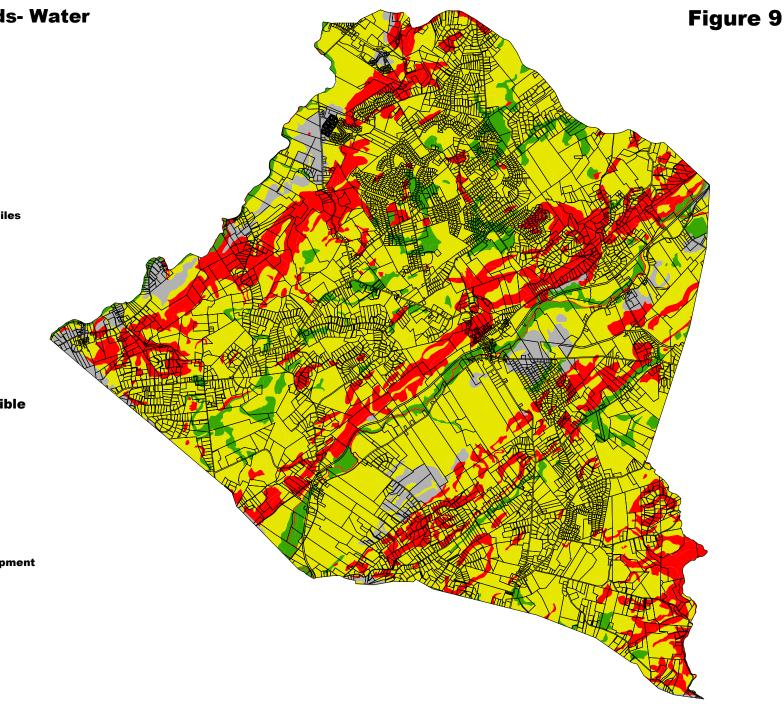
Not Highly Erodible
 Potentially Highly Erodible
 Highly Erodible Lands
 Not Classified

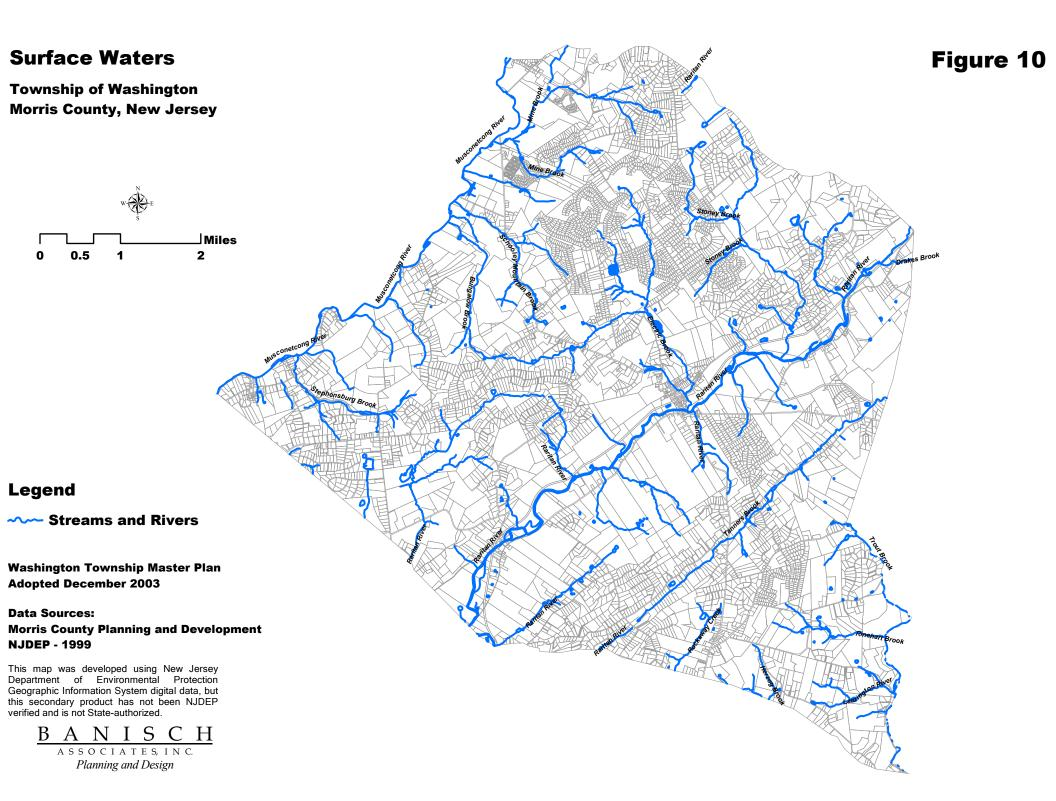
Washington Township Master Plan Adopted December 2003

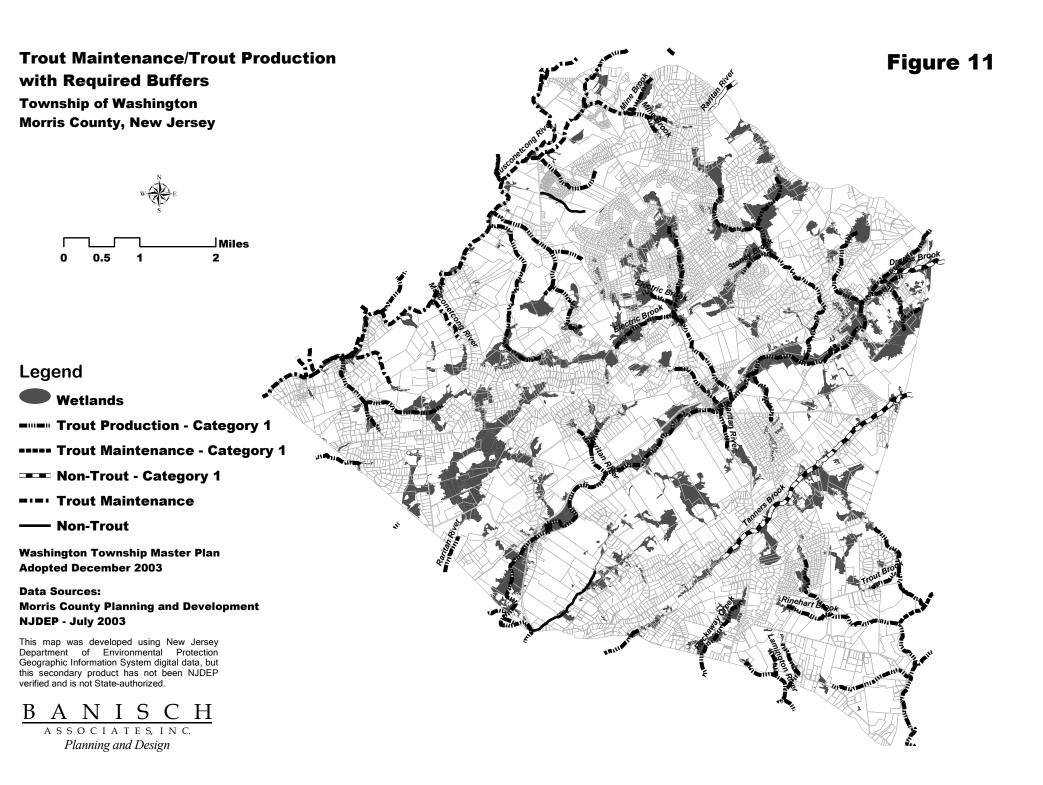
#### **Data Sources:**

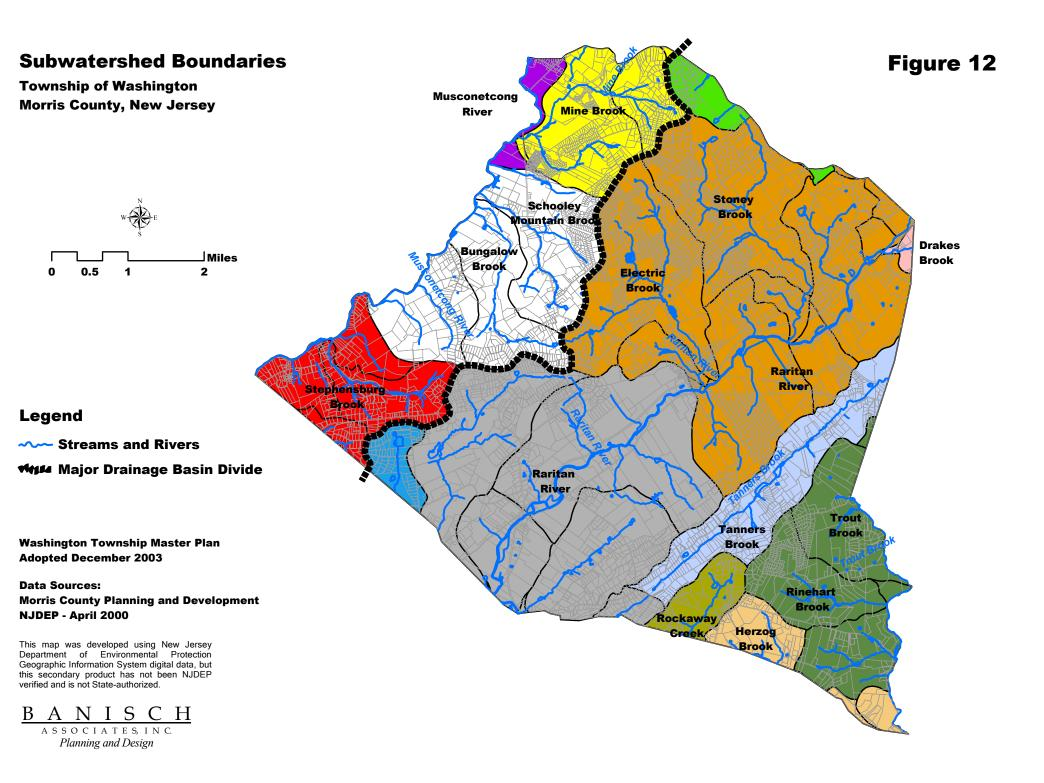
Morris County Planning and Development NJDEP and USDA NRCS - May 1999





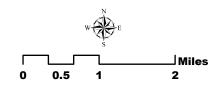






# **Wetland Types**

Township of Washington Morris County, New Jersey



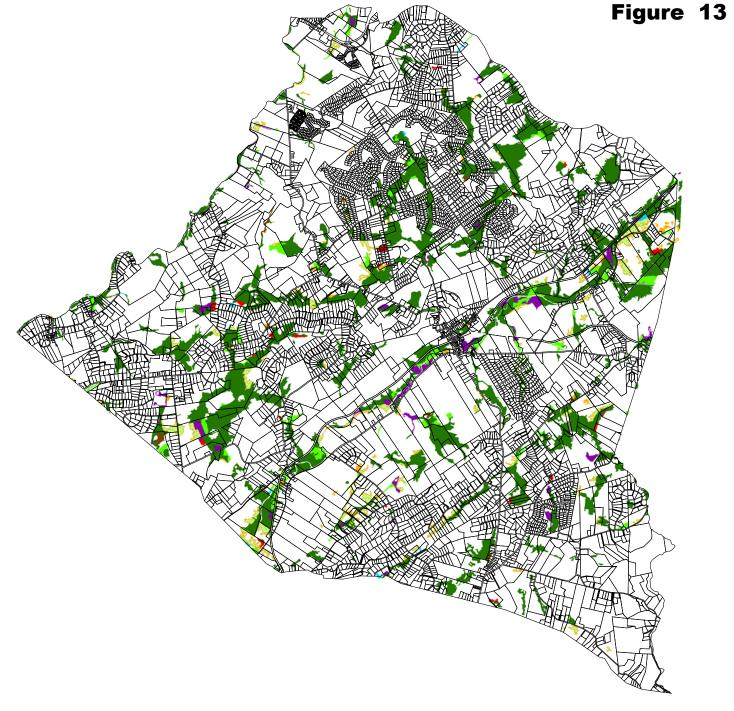
### Legend

- Agricultural Wetlands
- Coniferous Wooded Wetlands
- Deciduous Wooded Wetlands
- Deciduous Shrubby Wetlands
- **Successional Wetlands**
- Herbaceous Wetlands
- Disturbed Wetlands
- Managed Wetlands
- Wetland Right of Way

Washington Township Master Plan Adopted December 2003

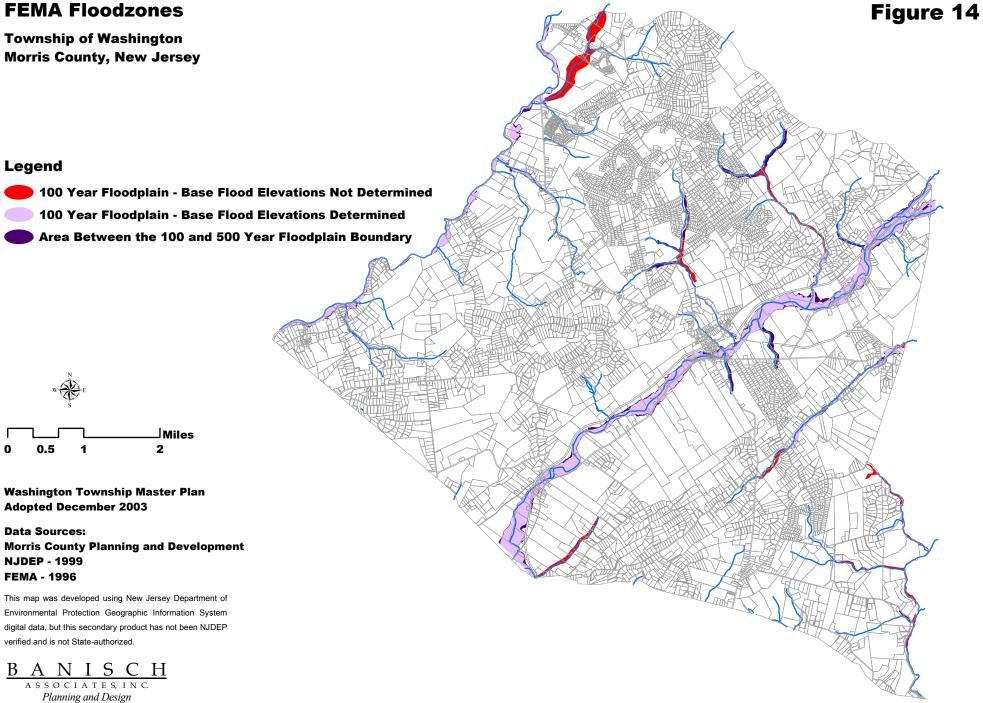
Data Sources: Morris County Planning and Development NJDEP - 1995 Land Use/Land Cover





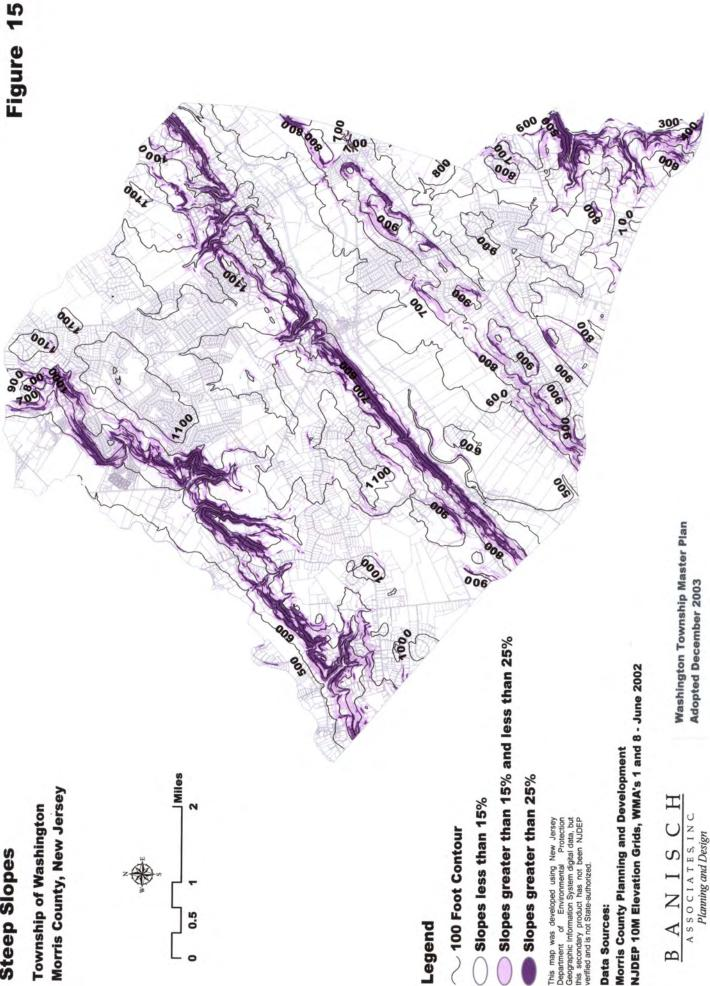
# **FEMA Floodzones**

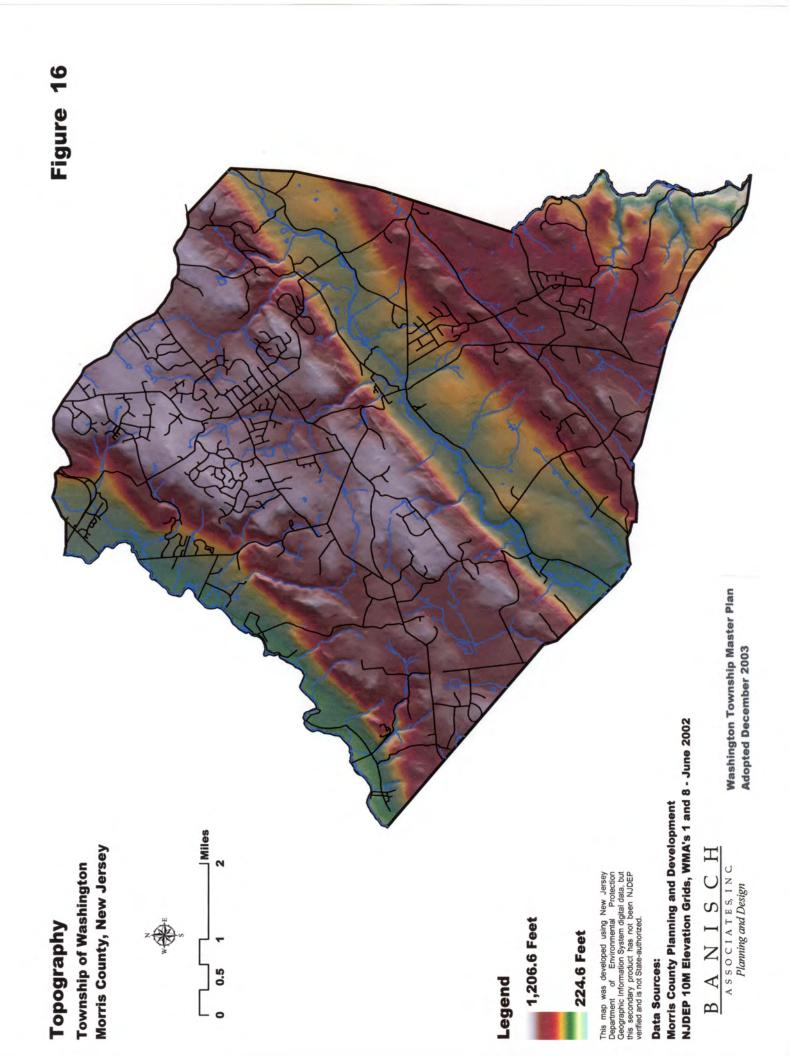
Morris County, New Jersey











# **Forested Areas - 1995**

**Township of Washington Morris County, New Jersey** 

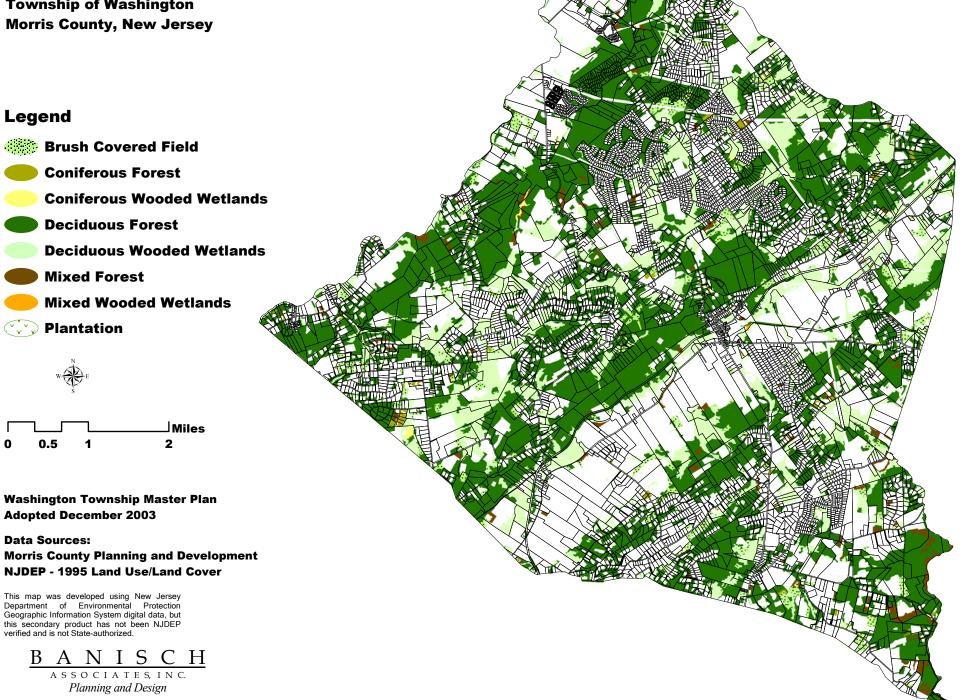


Figure 17

# **Agricultural Lands - 1995**

**Township of Washington** Morris County, New Jersey

# Figure 18 Miles 0.5 1 2 0 Legend Agricultural Plantation **Brush Covered Field Agricultural Wetlands Washington Township Master Plan Adopted December 2003 Data Sources: Morris County Planning and Development** NJDEP - 1995 Land Use/Land Cover This map was developed using New Jersey Department of Environmental Protection Geographic Information System digital data, but this secondary product has not been NJDEP verified and is not State-authorized. NISC А Н ASSOCIATES, INC.

Planning and Design

В

# **Critical Forest and Grassland Habitat Township of Washington**

### Morris County, New Jersey

#### Disclaimer:

- · These maps provide information regarding the location of areas identified to date by the New Jersey Department of Environmental Protection (DEP) as habitat for endangered or threatened wildlife species.
- DEP may identify additional endangered or threatened species habitat at any time if there is sufficient evidence that an area qualifies as threatened or endangered species habitat.
- · DEP may determine that an area shown on the maps as threatened or endangered wildlife habitat is not suitable for use as habitat. In that case, the area will no longer be classified as endangered or threatened species habitat.
- The maps will be updated periodically to reflect additional areas identified as threatened or endangered wildlife habitat, and to remove areas determined to be no longer suitable habitat for endangered or threatened wildlife.
- These maps show only areas identified as suitable habitat for threatened or endangered animal species, not threatened or endangered plant species. The DEP's method for identifying threatened or endangered plant species habitat can be found in the Department's Freshwater Wetlands Technical Manual, available from the Department's Office of Maps and Publications at (609) 777-1038.
- · Any wetlands boundaries shown on these maps are approximate and are for guidance only. Therefore, these maps are not an accurate indication of whether DEP will classify an area as exceptional resource value wetland under the DEP's freshwater wetlands rules. To obtain a determination of whether or where wetlands are located on a property and the resource value classification of a wetland, contact the DEP and apply for a letter of interpretation under the freshwater wetlands rules, N.J.A.C. 7:7A-3.

### Legend

#### **Grassland Habitat**

**Rank 1 Grassland Habitat Rank 3 Grassland Habitat Rank 4 Grassland Habitat Rank 5 Grassland Habitat** 

#### Forest Habitat

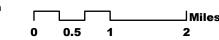
- **Rank 1 Forest Habitat**
- **Rank 3 Forest Habitat**
- **Rank 4 Forest Habitat**

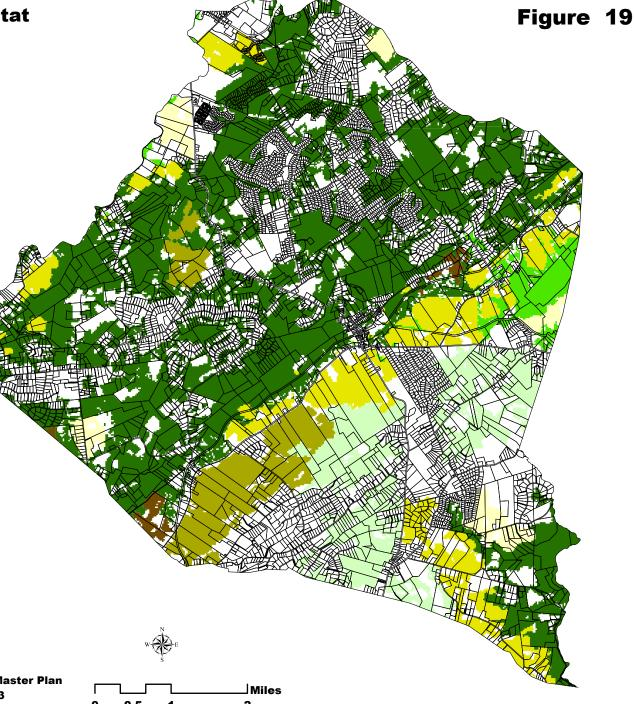
This map was developed using New Jersey Department of Environmental Protection Geographic Information System digital data, but this secondary product has not been NJDEP verified and is not State-authorized.

#### **Data Sources: Morris County Planning and Development** NJDEP ENSP Landscape Project - October 2001



Washington Township Master Plan Adopted December 2003





### **Critical Emergent and Forested Wetland Habitat** Township of Washington Morris County, New Jersey

#### Disclaimer:

- These maps provide information regarding the location of areas identified to date by the New Jersey Department of Environmental Protection (DEP) as habitat for endangered or threatened wildlife species.
- DEP may identify additional endangered or threatened species habitat at any time if there is sufficient evidence that an area qualifies as threatened or endangered species habitat.
- DEP may determine that an area shown on the maps as threatened or endangered wildlife habitat is not suitable for use as habitat. In that case, the area will no longer be classified as endangered or threatened species habitat.
- The maps will be updated periodically to reflect additional areas identified as threatened or endangered wildlife habitat, and to remove areas determined to be no longer suitable habitat for endangered or threatened wildlife.
  These maps show only areas identified as suitable habitat for threatened or endangered animal species, not threatened or endangered plant species. The DEP's method for identifying threatened or endangered plant species habitat can be found in the Department's Freshwater Wetlands Technical Manual, available from the Department's Office of Maps and Publications at (609) 777-1038.
- Any wetlands boundaries shown on these maps are approximate and are for guidance only. Therefore, these maps are not an accurate indication of whether DEP will classify an area as exceptional resource value wetland under the DEP's freshwater wetlands rules. To obtain a determination of whether or where wetlands are located on a property and the resource value classification of a wetland, contact the DEP and apply for a letter of interpretation under the freshwater wetlands rules, N.J.A.C. 7:7A-3.

### Legend

#### **Forested Wetland Habitat**

- Rank 1 Habitat Rank 3 Habitat Rank 5 Habitat Emergent Habitat
- Rank 1 Habitat
  Rank 3 Habitat
- 🔵 Rank 5 Habitat

Washington Township Master Plan Adopted December 2003

**Data Sources:** 

Morris County Planning and Development NJDEP ENSP Landscapes Project - October 2001



